


At Village :-Chachiyawas, Sikar Road, Near Bhagwant University, Ajmer, Raj.



Vidhyashry Block-A

Happy

Shopping Entertainment & Recreational Activity

- D-Mart (9.4 km)
- OM Toyota (10.1 km)
- Vishal Mega Mart (10.1 km)
- Anasagar Chaupati garden (10.9 km)
- Maya Mandir Multiplex Cinema Hall (11 km)
- Subhash Udhyan (11.2 km)
- Patel Stadium (11.4 km)
- Seven wonder Park (12.3)
- Jain Temple, Gyanoday Nagar (15 km)
- Krishi Upaj Mandi (17 km)
- Birla City Water Park (23.6 km)
- Greenland Water Park (25.4 km)

RIICO Palra Industrial Area (17.5km)

- Sandeep Motors Pvt. Ltd.
- Godrej Agrovet Limited
- IGL CNG & LNG Filling Station
- Multi Auto Car Workshops
- gayatri sands pvt. Ltd
- Parwani Castings & Machines Pvt. Ltd.
- Fatehpuria Machines Pvt. Ltd.
- Agrodaya Products Pvt. Ltd.

Makhupura Industrial Area (19.6km)

- Shrinath Cargo Private Limited
- Parle Factory
- Laxmi plastic industries
- Ajmer Wood Products Ltd.
- Schoolnet india Itd. fitness centre
- Shri Vishwakarma Engg. Works
- Shree rajasthan industries
- Shree Ambika Cable Machine Private Limited
- Mahindra First Choice Services 4 Wheeler
- RSRTC Workshop

Transportation

- Pushkar Bypass Rd (2.2 km)
- Kayad Chauraha (7 km)
- National Highway (NH 8), (7.5 km)
- Ghooghra Helipad (8.8 km)
- Ajmer Dipot work shop Stand (9.2 km)
- Ladpura Road (9.5 km)
- Ajmer Bus Depo (10.9 km)
- Ladpura Railway Station (12.7 km)
- Ajmer Junction (12.7 km)
- Madar Junction (13.3 km)
- Kishangarh Airport (27.6 km)

School & College

- Bhagwant University, Ajmer (200 mtr.)
- Delhi World Public School (DWPS) (350 mtr.)
- Ajmer Institute of Technology College (2.9 km)
- Medical Collage(Ayurved Nursing College), (4.5 km)
- Aryan College (4.8 km)
- Neerja Modi School (4.8 km)
- RR College of Nursing (5.9 km)
- Sanskriti The School (6.3 km)
- MDS University, Pushkar Bypass Road (7.3 km)
- Sophia Girls' College Ajmer (10.7 km)
- National Military School (11.2 km)
- JLN Medical Collage (11.5 km)
- Prithviraj Chauhan Government College (13.8 km)
- Mayo College Ajmer (14 km)
- Government Engineering college, Kiranipura (15.7 km)
- Dayanand College (17 km)
- Govt. Polytechnic College, Makhupura (19.2 km)
- Govt. Women Engineering College (19.4 km)
- Govt. ITI College (19.8 km)

Vidhyashry Block-A

RERA No.: RAJ/P/2023/2711

Major Project Attractions

Govt. Offices

- Rajasthan Mahila Kalyan Mandal Cha. (600 mtr.)
- Inspector General, Registration & Stamps Department (4.9 km)
- Panchayat Training Centre (5.5 km)
- Revenue Research & Training Institute RRTI (8.4 km)
- Ajmer Smart City Office (8.8 km)
- ADA Under Construction New Office (8.9 km)
- RTO Office Ajmer (9 km)
- Sub Registrar Office (10 km)
- Rajasthan Public Service Commission (RPSC), (10.2 km)
- Excise Department (10.2 km)
- Senior Town Planning Department (10.4 km)
- New Board of Sec. Edu. Raj. (RBSE Board) (10.4 km)
- Regional Office Of CBSE (10.6 km)
- District & Sessions Court (11.2 km)
- Police Training Center (11.8 km)
- CRPF Center (12.9 km)
- Management & Commerce Institute of Global (13.6 km)
- NWR Ajmer diesel loco and wagon workshop (15.2 km)
- HMT Machine Tools Limited (18.4 km)
- HMT GSS and JEN office (18.4 km)
- Indian Oil Corporation Servo cfa (18.9 km)
- National Researcher Centre on Seed Spices (24.1 km)

Hospitals

- Br Shastri Hospital (1.9 km)
 Under Construction
- Janana Hospital (4.1 km)
- Bharat Hospital (9.4 km)
- UTTARA Charitable Hospital (10.2 km)
- Mittal Hospital (13.1 km)
- St. Francis Hospital (13.4 km)
- Sewa Mandir Foundation (14.5 km)

Restaurant & Hotel

- Shakti Resort Puskar Bypass Road (5 km)
- Pratap Mahal, Puskar Bypass (7.8 km)
- Gorband Garden Restaurant (8.5 km)
- Paradizzo hotel & Resorts (9.1 km)
- Bhanwar Singh Palace (9.7 km)


RERA No.: RAJ/P/2023/2711

ATTRACTIONS & PLACES TO VISIT AND EXPLORE IN AJMER



DARGAH THE AJMER SHARIF

ADHAI DIN KA JHONPDA



SONIJI KI NASIYAN



NARELI JAIN TEMPLE

SAI BABA TEMPLE



AJMER GOVERNMENT MUSEUM

TARAGARH FORT






Outer Boundary Wall with Wire Fencing



Water Tank



Interlocking Tiles Road



Curve Stone



Park Boundary Wall



Classic View in Park

Classic View in Park



Classic View in Park





Gazebo

Kids Play Area

Amenities





Water Borewell



Underground Electricity



Sewage Treatment Plant



Street Lights



Drip Irrigation



Green Plantation



CCTV Surveillance



Garbage collection




Arrow Plot Demarcation



Security Guard (For Common Area)



Speed Breaker





Retail Shop Area



Park Pathway

Other Amenities



Solar Panel

Underground Water Supply Pipe Line Underground Sewer Pipe Line

Sitting Bench